



# Surrey's countryside

How did you find your visit?
Booklet 1 of 3



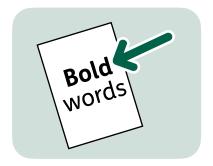
### **Easy Read**



This is an Easy Read version of some information. It may not include all of the information but it will tell you about the important parts.



This Easy Read booklet uses easier words and pictures. Some people may still want help to read it.



Some words are in **bold** - this means the writing is thicker and darker.
These are important words in the booklet.



Sometimes if a bold word is hard to understand, we will explain what it means.



Blue and underlined words show links to websites and email addresses. You can click on these links on a computer.

### What is in this booklet

About this booklet	4
Answering the questions	5
Questions for you to answer	6
Thank you	20
Find out more	21

#### About this booklet



This booklet is from Surrey County Council.



We look after the countryside in Surrey.



We want to make sure the countryside in Surrey is a nice place to visit.



As a visitor, we would like to know what you enjoy about visiting the countryside in Surrey.



Please answer the questions in this booklet to tell us about what you enjoy.

## **Answering the questions**




This booklet is booklet 1 of 3.

After answering the questions in this booklet, you should answer the questions in the other 2 booklets.



Please answer the questions thinking about the area of countryside in Surrey that you visited today or that you visit most often.



If you would like to tell us about more than 1 area, you can fill in all 3 booklets again.



Please send your answers to us by 30 May 2025.

# Questions for you to answer



Before you start, please tell us which of these areas you visited today and so are answering these questions about:

	Basingstoke Canal Centre and Towpath
	Chinthurst Hill
	Chobham Common
	Crooksbury Hill
	Leith Hill
	Newlands Corner
	Norbury Park
	Puttenham Common
	Rodborough Common
There	are more answers on the next

Staffhurst Wood
St Martha's Hill
Sheepleas
Shere Woodlands
Tice's Meadow
Tilburstow Hill
White Down
Wisley & Ockham Common
Worplesdon Commons - this includes Whitmoor Common, Chitty's Common and Britten's Pond

#### You as a visitor



**Question 1:** Who do you usually visit this area with?

Nobody - I visit on my own - please go to question 2
Other adults - like family or friends - please go to question 2
A child or children - please go to question 2
An organised activity group - please go to question 2
A dog or dogs - please go to question 1a



Question 1a: How many dogs do y	ou
bring to this area?	

1
2
3
4
5
6
More than 6



#### **Question 1b:** Are the dogs yours?

No

Yes

Some of them



**Question 1c:** Do you use and pay for a professional dog walker?

Yes - please go to question 1d
No - please go to question 2
I am a professional dog walke



All dog walking businesses that sign up to our professional dog walking code of conduct will be shared on our website.



You can sign up to the code of conduct here:

www.customer.surreycc.gov.uk/dogwalker-code-of-conduct



**Question 1d:** If you use a professional dog walker, please tell us the name and details of the dog walking business you use:

1		١
Л	L	Į



**Question 2:** Including yourself, how many people do you usually visit this area with?

	1 - I visit alone
	2
	3
	4
	5
	More than 6
<b>Quest</b> this ar	ion 3: How often do you visit
	_
	rea?
	ea? Every day
	ea? Every day Once a week
	Every day Once a week Once every 2 weeks



**Question 4:** What time of year do you usually visit this area?

Spring
Summer
Autumn
Winter
All year round
When there are events on in the area



**Question 5:** What time of the day do you usually visit this area?

6am to 7am
7am to 8am
8am to 9am
9am to 12pm
12pm to 3pm
3pm to 5pm
5pm to 6pm
Later than 6pm



# **Question 6:** How long do you usually visit this area for?

Less than 15 minutes
15 to 30 minutes
31 to 60 minutes
Up to 2 hours
Up to 3 hours
Up to 4 hours
More than 4 hours



**Question 7:** How do you usually travel to this area?

Car
Walking
Cycling
Motorbike
Public transport, like the bus
Taxi
Community bus service - this is a bus service that is for a local area and is run by a local group.
Other - please tell us more below:



**Question 8:** What do you use to find directions to this area?

Google Maps
Apple Maps
Satnav
What3words
Street view
Road atlas
I live in the area so I did not need directions



**Question 9:** Which of these answers best describes you:

I know the Countryside Code and I follow the guidelines in it
I know the Countryside Code but I do not always follow the guidelines in it
I have heard of the Countryside Code, but I do not know the guidelines in it
I do not know what the Countryside Code is

#### Visiting this area



**Question 10:** How did you find out about the area that you are answering these questions about?

You can tick as many answers as you like.

	Someone told me about it	
	I have driven past it before	
	By searching on the internet	
	I live in the local area and have always known about it	
	The Countryside Matters newsletter	
	The Surrey County Council Surrey Matters newsletter	
	A local magazine	
There are more answers on the next		


page.

Social media
I went to an event there before
Other - please tell us more below:

## Thank you



Thank you for answering these questions.



Please now answer the questions in booklet 2 and booklet 3.

#### Find out more



If you want to find out more, please contact Surrey County Council by:

Email: <u>countryside.estate@surreycc.gov.uk</u>



Phone: 03456 009 009
 or +44 20 8541 9944 if you are in a
 different country.
 (Both numbers 9am to 5pm, Monday
 to Friday, except bank holidays)



 Textphone (via Text Relay): 18001 03456 009 009



• Text: 07860 053 465

This Easy Read booklet was produced by <u>easy-read-online.co.uk</u>
The booklet includes images licensed from Photosymbols & Shutterstock.