




Surrey's countryside How did you find your visit? Booklet 3 of 3



Easy Read



This is an Easy Read version of some information. It may not include all of the information but it will tell you about the important parts.



This Easy Read booklet uses easier words and pictures. Some people may still want help to read it.



Some words are in **bold** - this means the writing is thicker and darker. These are important words in the booklet.



Sometimes if a bold word is hard to understand, we will explain what it means.



<u>Blue and underlined</u> words show links to websites and email addresses. You can click on these links on a computer.

What is in this booklet

About this booklet	4
Questions for you to answer	5
Thank you	24
Find out more	25

About this booklet



This booklet is from Surrey County Council.



This booklet is booklet 3 of 3.

You should answer the questions in the other 2 booklets before answering these questions.



You can find more information about these questions in booklet 1.



When you answer the questions, please think about the area of countryside in Surrey that you visited today or that you visit most often, as you selected in booklet 1.

Questions for you to answer



Visiting in the future

Question 21: What would make you want to visit this area more often?

You can tick as many answers as you like.



Food services, like a cafe or food truck



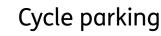
Toilets



A better car park or more car parking spaces



More accessible paths





More bins

Cycle trails

There are more answers on the next page.



Picnic areas

Play areas

Better public transport to the area

Other - please tell us more below:



Question 22: What kind of electric charging points would you like to see in this area?

You can tick as many answers as you like.



Electric car charging points



Electric motorbike charging points



Electric bicycle charging points

There are more answers on the next page.



Charging points for technology, like phones and tablets



None



Question 23: Which of these answers would you give money to this area for?

You can tick as many answers as you like.



Looking after viewpoints these are places in the area where people can stand to get a good view



Looking after paths



Planting trees



Making new walking trails



I would give my time by volunteering



Making new cycling trails

There are more answers on the next page.

Protecting wildlife

Activities for local people

Activities for families

Benches and trees that are for a person who has died



None of these answers

Other - please tell us more below:



Question 24: Did you know that Surrey County Council manages the area you are answering these questions about?

Yes No



Question 25a: Which of these areas do you know of and have visited?

You can tick as many answers as you like.

Basingstoke Canal Centre and Towpath

Chinthurst Hill

Chobham Common

Crooksbury Hill

Leith Hill

Newlands Corner

Norbury Park

Puttenham Common

Rodborough Common

Staffhurst Wood

St Martha's Hill

There are more answers on the next page.

9

Sheepleas

Shere Woodlands

Tice's Meadow

Tilburstow Hill

White Down

Wisley & Ockham Common

Worplesdon Commons - this includes Whitmoor Common, Chitty's Common and Britten's Pond



Question 25b: Which of these areas do you know of but have **not** visited?

You can tick as many answers as you like.



Basingstoke Canal Centre and Towpath

Chinthurst Hill

Chobham Common

Crooksbury Hill

Leith Hill

Newlands Corner

Norbury Park

Puttenham Common

Rodborough Common

Staffhurst Wood

St Martha's Hill

There are more answers on the next page.

| Sł | Sł | Ті | Ті | W | W | W | W | М

Sheepleas

Shere Woodlands

Tice's Meadow

Tilburstow Hill

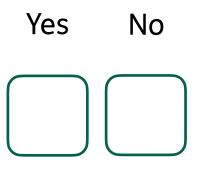
White Down

Wisley & Ockham Common

Worplesdon Commons - this includes Whitmoor Common, Chitty's Common and Britten's Pond



Question 26: Did you know that you can hire some of our countryside areas for events?



Knowing about this area



Question 27: Where do you find information about the countryside in Surrey?

You can tick as many answers as you like.



Internet search, like Google



Surrey County Council Countryside website



Surrey Hills National Landscape (AONB) website



National Trust



Visit Surrey



Trip advisor



Local magazines or newspaper

There are more answers on the next page.



Apps on your phone that plan journeys for you like Apple Maps or Strava



Social media like Facebook and Instagram



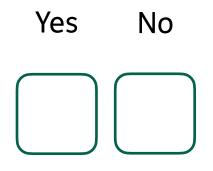
Other - please tell us more below:

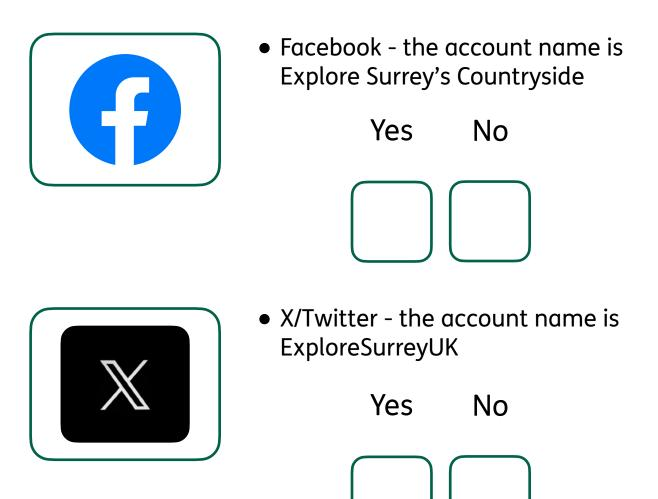


Question 28a: Please tick yes or no to show whether you follow any of Surrey's Countryside social media accounts:



 Instagram - the account name is ExploreSurreyUK







• Other local group social media accounts, like any Facebook groups for local areas

Yes No





Question 28b: If you do follow any other local group social media accounts, please write the account names below:



Question 29a: Are you signed up for our Countryside Matters newsletter?



Yes - please go to question 29b



No - please go to question 30



You can sign up to get the Countryside Matters newsletter here: <u>www.pages.comms.surreycc.info/</u> <u>pages/subscribe-countryside-matters</u>



Question 29b: What kind of topics would you like to see in future copies of the newsletter?





Question 31: Is there anything you would like to share with us about this site? Please tell us below:





Getting involved

We want to know if you would like to take part in events, **focus groups** or more surveys about the countryside in Surrey in the future.

A **focus group** is a small group of people who meet to talk about a product, service or idea.



Please tick this box if you would like to take part:





Please tick the box if you would like to sign up for our Countryside Matters Newsletter.

The newsletter will tell you about what is happening in the countryside in Surrey.



If you ticked either of the boxes on page 22, please tell us:



Your first name:



Your second name:



Your email:



About you

We want to make sure we hear from lots of different groups of people who live in Surrey.



Answering these questions will help us to check who we have heard from.

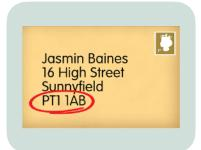


You do not have to answer any of these questions if you do not want to.



You can read how we keep your information safe and private on our website:

www.surreycc.gov.uk/privacy




Question 32: Please tell us your postcode:



Question 33: How old are you? Under 18 18 to 24 25 to 34 35 to 44 45 to 54 55 to 64 65 to 74 75 or over I do not want to say



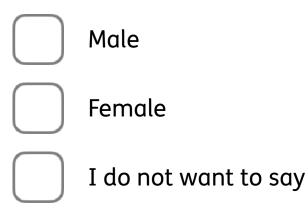
Question 34: Do you have a long term illness or disability that affects what you can do in your daily life?





Question 35: What is your sex?

At birth, people are given a **sex** as either female or male. This is decided by a doctor and based on the person's private parts.





Question 36: What is your **ethnic background**?

Your **ethnic background** is your race and the country that your family comes from.



Asian or Asian British



Black, Black British, Caribbean or African



More than 1 ethnic background



White

Other ethnic background please tell us your ethnic background below:

I do not want to say

Thank you



Thank you for answering these questions.



Please fill in all 3 booklets again if you would like to tell us what you think of a different area of Surrey's countryside.



If you would like a copy of your answers sent to you, please tell us your email address:

Find out more



If you want to find out more, please contact Surrey County Council by:

• Email: <u>countryside.estate@surreycc.gov.uk</u>



Phone: 03456 009 009 or +44 20 8541 9944 if you are in a different country.
(Both numbers 9am to 5pm, Monday to Friday, except bank holidays)



• Textphone (via Text Relay): 18001 03456 009 009



• Text: 07860 053 465

25

This Easy Read booklet was produced by <u>easy-read-online.co.uk</u> The booklet includes images licensed from Photosymbols & Shutterstock.